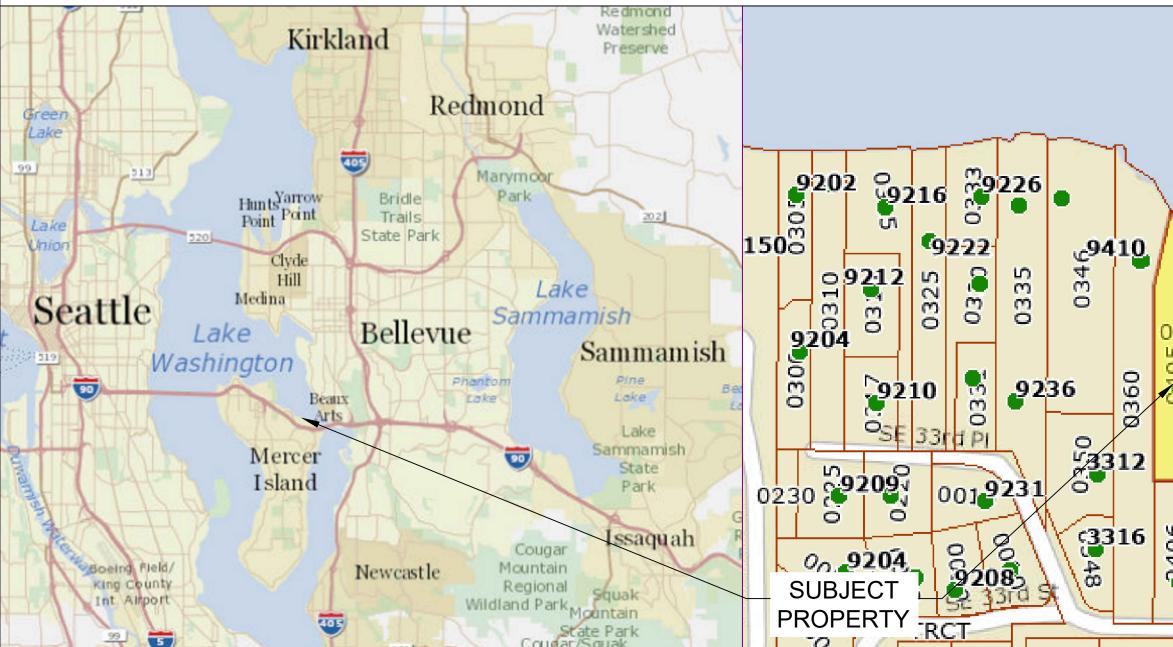
SITE PLAN



Pin: 4139300405

Legal Description:LAKEMONT ADD UNREC POR GL 4 SEC 7-24-5 DAF - BAAP 834 FT N & 211 FT W OF SE COR SD GL 4 TH W 65 FT TH N TO SH OF LAKE WASH TH SELY ON SD SH LN 150 FT M/L TA 212.60 FT LESS POR LY WITHIN FOLG BAAP 834 FT N & 276 FT W OF SE COR SD GL 4 TH N TAP 100 FT S OF SH LAKE WASH & TPOB TH CONTG N 100 FT TO SH LAKE WASH TH ON SD SH LN SD SH LN SELY TPOB TH S TO LN 834 FT N OF S LN SD GL 4 TH W ON SD LN 10 FT TH N TO TPOB TGW 2ND CL SH LDS ADJ REMAINDER THOF LY NWLY OF LN DAF - BAAP 834 FT N & 211 FT W OF SE COR SD GL 4 TH N TAP 100 FT SOF SH LAKE WASH & TPOB TH S TO LN 834 FT N OF S LN SD GL 4 TH W ON SD LN 10 FT TH N TO TPOB TGW 2ND CL SH LDS ADJ REMAINDER THOF LY NWLY OF LN DAF - BAAP 834 FT N & 211 FT W OF SE COR SD GL 4 TH W ON SD LN 10 FT TH N TO TPOB TGW 2ND CL SH LDS ADJ REMAINDER THOF LY NWLY OF LN DAF - BAAP 834 FT N & 211 FT W OF SE COR SD GL 4 TH W ON SD LN 10 FT TH N TO TPOB TGW 2ND CL SH LDS ADJ REMAINDER THOF LY NWLY OF LN DAF - BAAP 834 FT N & 211 FT W OF SE COR SD GL 4 TH W ON SD LN 10 FT TH N TO TPOB TGW 2ND CL SH LDS ADJ REMAINDER THOF LY NWLY OF LN DAF - BAAP 834 FT N & 211 FT W OF SE COR SD GL 4 TH W ON SD LN 10 FT TH N TO TPOB TGW 2ND CL SH LDS ADJ REMAINDER THOF LY NWLY OF LN DAF - BAAP 834 FT N & 211 FT W OF SE COR SD GL 4 TH W ON SD LN 10 FT TH N TO TPOB TGW 2ND CL SH LDS & TERM SD LN PER LATERAL LN AGREEMENT REC# 20160408000136 & SURV REC# 20160408900001 Plat Block:

Plat Lot: D PARCEL:

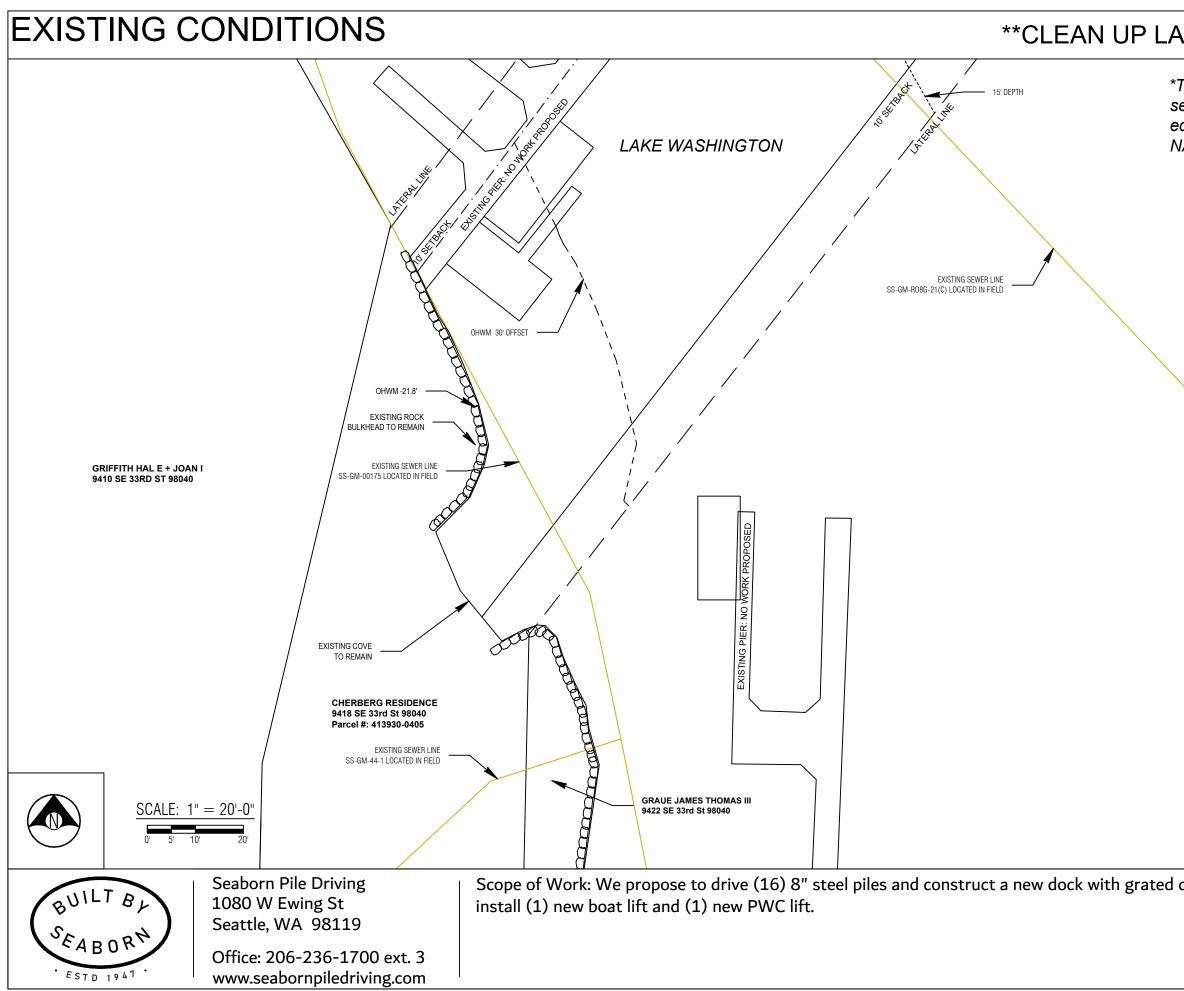
LAT: 47.58148 LONG: -122.21175 LAT:47.582071 LONG: -122.211743

DOCK:

BUILT BY
SEABORN
· ESTD 1947 ·

Seaborn Pile Driving 1080 W Ewing St Seattle, WA 98119 Office: 206-236-1700 ext. 3 www.seabornpiledriving.com Scope of Work: We propose to drive (16) 8" steel piles and construct a new dock with grated of install (1) new boat lift and (1) new PWC lift.

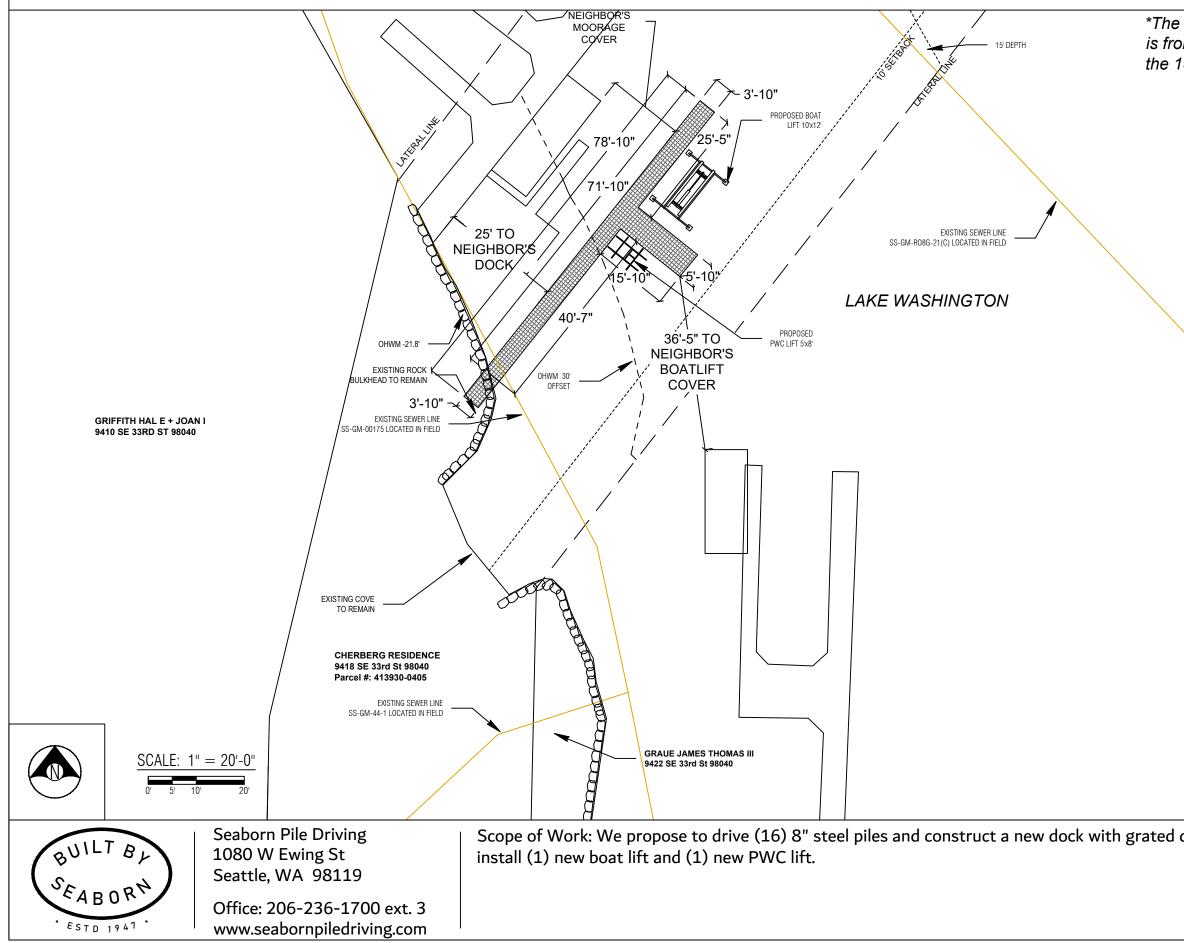
decking material. We also propose to	SHEET	A1.U
P N OF POB TH S TO POB LESS S 7 50 FT TH SWLY TAP 10 FT E OF 4 TH N 528.31 TO ORDINARY HIGH	Datum: CORPS OF ENGINEERS 1919 SE Quarter Of Section 07, Township 24	Adjacent Uwners GRIFFITH HAL E+JOAN I 9410 SE 33RD ST 98040
9412 ⁶ 9432 10602	l, Range 05	GRAUE JAMES THOMAS III 9422 SE 33RD ST 98040
360 9418 9422 / 9426 0 0 0 0 0 0 0 0 0 0 0 0 0 0 0 0 0 0 0	Applicant: Cherberg Residence 94.18 SE 33rd Street Mercer Island, WA 98040	Created:
	County: Kin Location: Lak	Last Updated: 6/30/2023 4:21 PM Shop
	King County Lake Washington	4:21 PM Shop



	NWS-201 PAGE 2	
decking material. We also propose to	S	A2.0
	Datum: CORPS OF ENGINEERS 1919 SE Quarter Of Section 07, Township 24, Range 05	Adjacent Owners: GRAUE JAMES THOMAS III GRIFFITH HAL E+JOANI 9410 SE 33RD ST 98040
	Applicant: Cherberg Residence 9418 SE 33rd Street Mercer Island, WA 98040	Created:
AKE AROUND PROJECT** The 21.8-foot OHWM shown on the plan set is from the CORPS datum and is equivalent to the 18.5-foot OHWM in the NAVD 1988 datum	County: King County Location: Lake Washington	Last Updated: 6/30/2023 4:21 PM Shop
	Ę	

PROPOSED

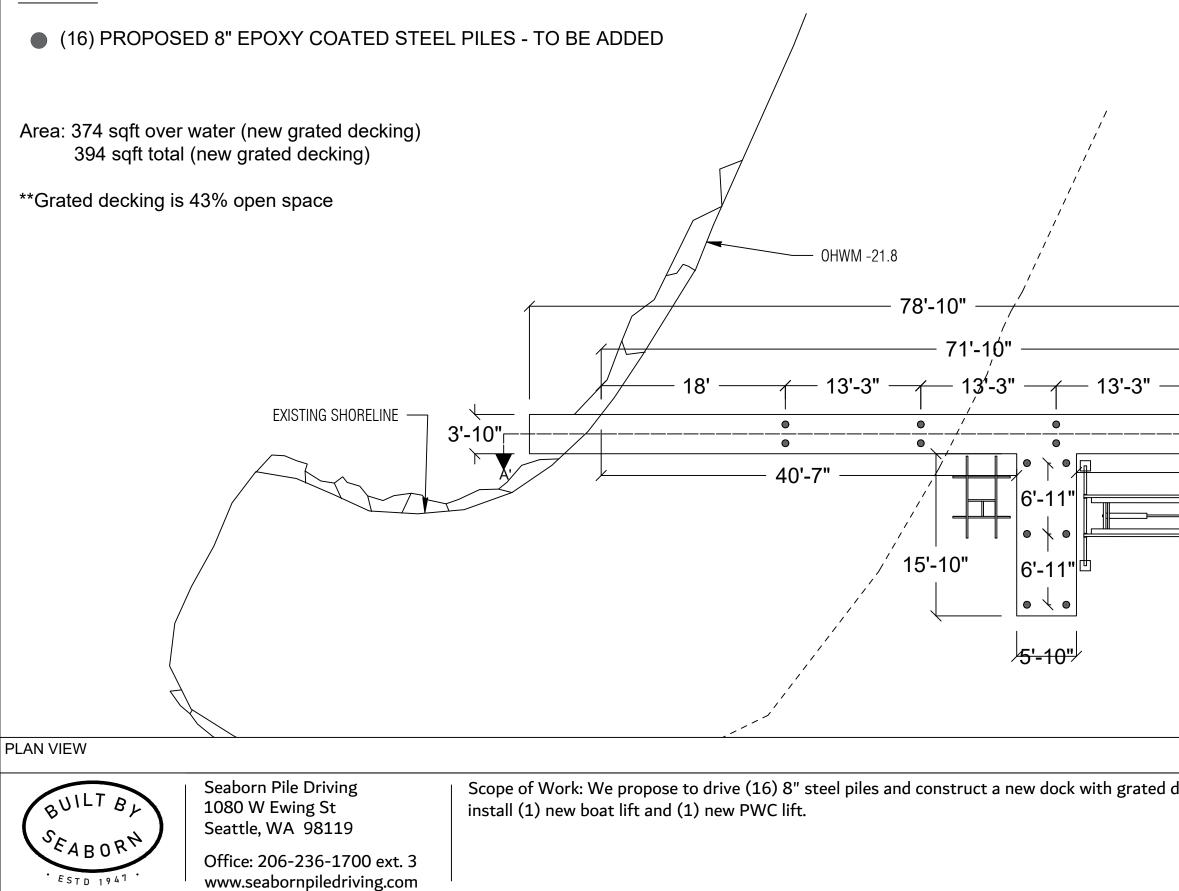
**CLEAN UP LA



	NWS-201 PAGE 3 C	
decking material. We also propose to	S	A3.0
	Datum: CORPS OF ENGINEERS 1919 SE Quarter Of Section 07, Township 24, Range 05	Adjacent Owners: GRIFFITH HAL E+JOAN I 9410 SE 33RD ST 98040 9422 SE 33RD ST 98040
	Applicant: Cherberg Residence 9418 SE 33rd Street Mercer Island, WA 98040	Created:
	County: Location:	Last Updated: 6/30/2023 4:21 PM Shop
AKE AROUND PROJECT** 21.8-foot OHWM shown on the plan set om the CORPS datum and is equivalent to 18.5-foot OHWM in the NAVD 1988 datum	King County Lake Washington	:023 4:21 PM Shop
	u	

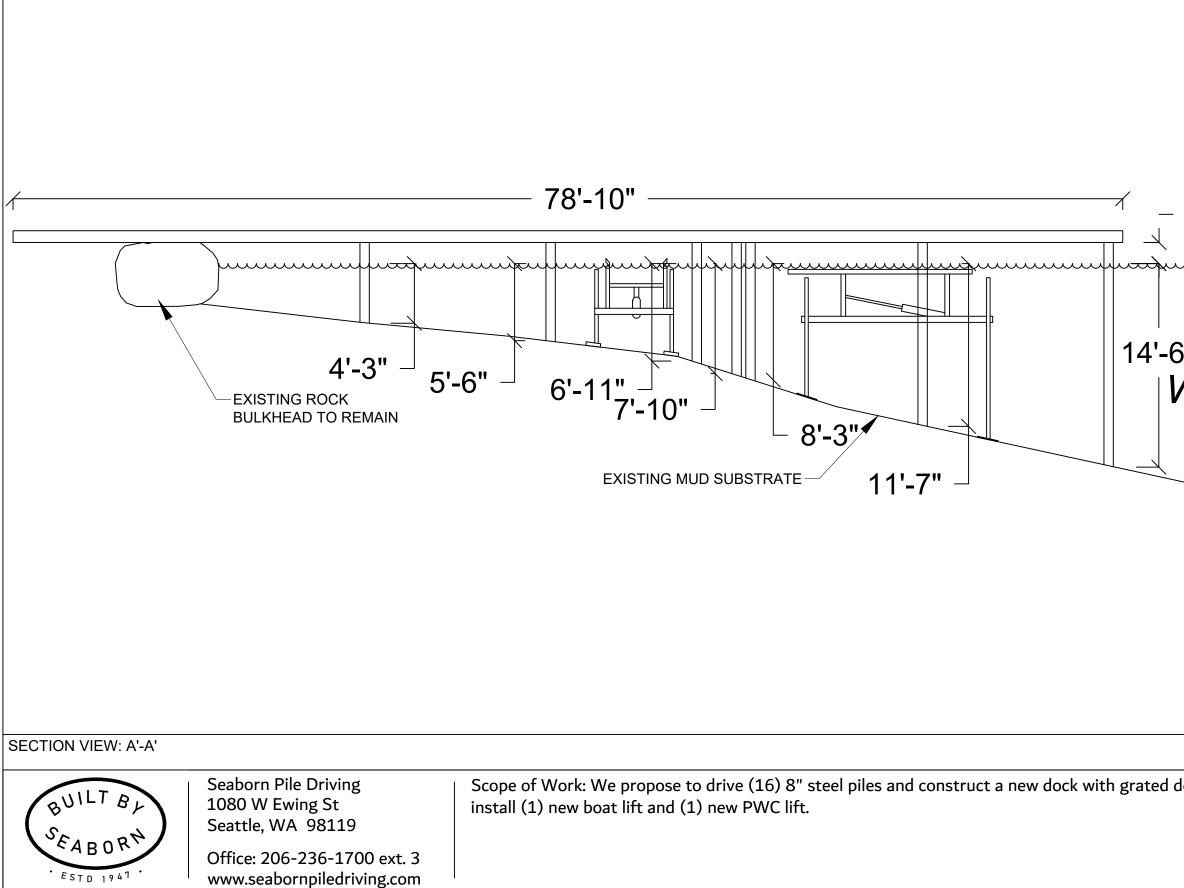
PIER DETAILS - EXISTING/PROPOSED

LEGEND



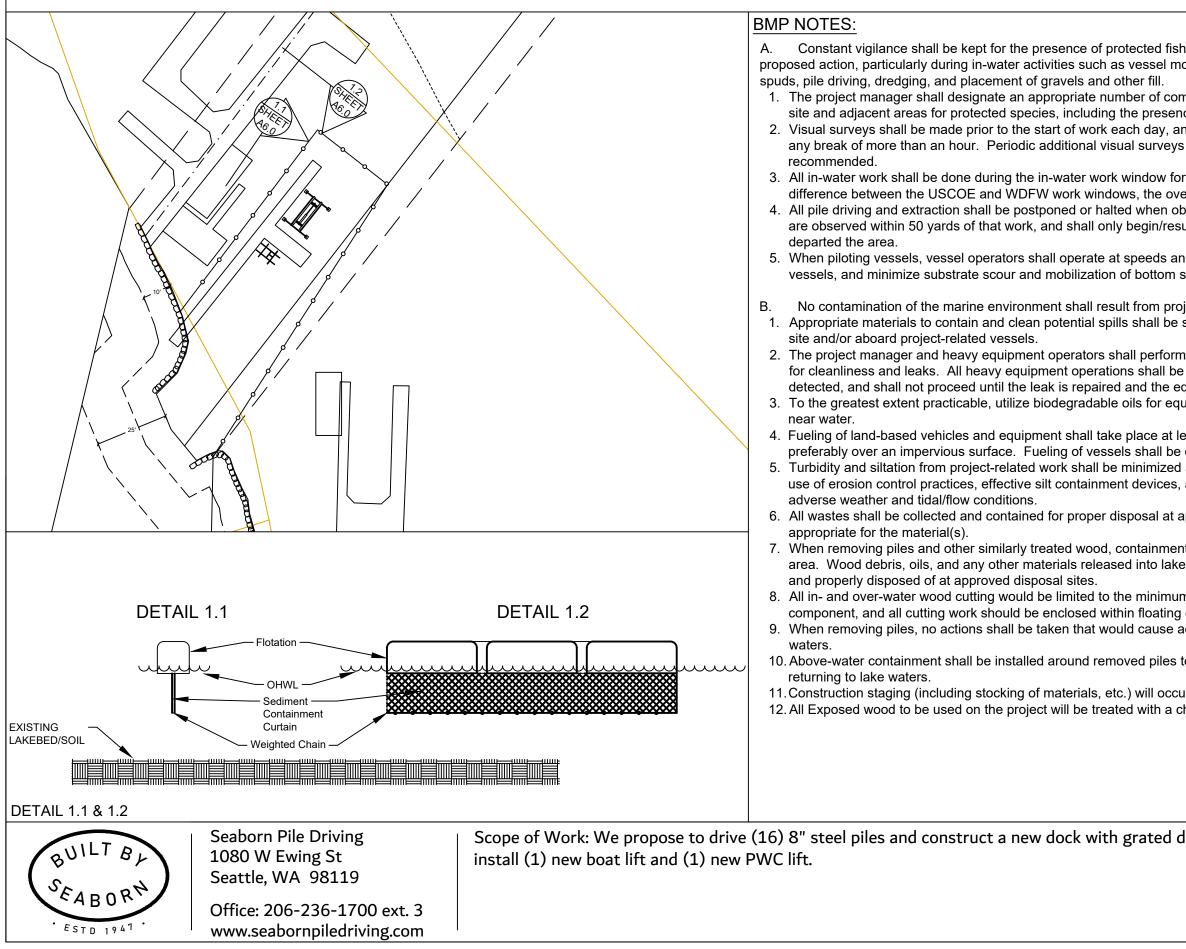
	ton	
	King County Lake Washington	Last Updated: 6/30/2023 4:21 PM Shop
	County: Location:	Last Updated: 6/30
	Applicant: Cherberg Residence 9418 SE 33rd Street Mercer Island WA 98040	Created:
25'-5" X	Datum: CORPS OF ENGINEERS 1919 SE Quarter Of Section 07, Township 24, Range 05	Adjacent Owners: GRIFFITH HAL E+JOAN I GRAUE JAMES THOMAS III 9410 SE 33RD ST 98040 9422 SE 33RD ST 98040
	Datum: C(SE Quarte	Adjacent Ow GRIFFITH HAL E+JOAN 9410 SE 33RD ST 98040
decking material. We also propose to	SHEET	A4.0
	NWS-201 PAGE 4	

PIER DETAILS PROPOSED



decking material. We also propose to	SHEET	A5.0
	Datum: CORPS OF ENGINEERS 1919 SE Quarter Of Section 07, Township 24, Range 05	Adjacent Owners: GRAUE JAMES THOMAS III 9410 SE 33RD ST 98040 9410 SE 33RD ST 98040
1'-6" OHWL 5" LAKE NASHINGTON	Applicant: Cherberg Residence 9418 SE 33rd Street	Mercer Island, WA 98040 Created:
	County: King County Location: Lake Washington	Last Updated: 6/30/2023 4:21 PM Shop

BMP INFORMATION



mpetent observers to survey the project nce of fish as conditions allow. Ind prior to resumption of work following s throughout the work day are strongly	County: King (Location: Lake	: 6/30/20
or the waterbody. Where there is a verlap of the two shall apply. bvious aggregations or schooling of fish sume after the animals have voluntarily	County: Locatio	Last Updated: 6/30/2023 4:21 PM Shop
nd power settings to avoid grounding sediments.	lence t	8040
oject-related activities. stored and readily available at the work	g Resid ^{3rd Stree}	nd, WA 9
n daily pre-work equipment inspections e postponed or halted should a leak be equipment is cleaned. uipment that would be operated in or	Cherberg Residence 9418 SE 33rd Street	Mercer Island, WA 98040
east 50 feet away from the water, e done at approved fueling facilities. I and contained through the appropriate , and the curtailment of work during	Applicant: (Created:
approved upland disposal sites	e 05	IOMAS III 98040
nt booms must fully enclose the work e waters must be collected, removed,) 4, Range	GRAUE JAMES THOMAS III 9422 SE 33RD ST 98040
m required to remove the subject wood g containment booms. adhering sediments to return to lake	EERS 1919 ownship 24	GRAU 9422 5
to prevent sediment laden waters from	NGINE 07, T	
ur on the supply barge. cheminite treatment.	Datum: CORPS OF ENGINEERS 1919 SE Quarter Of Section 07, Township 24,	Adjacent Owners: GRIFFITH HAL E+JOAN I 9410 SE 33RD ST 98040
decking material. We also propose to	SHEET	A6.0
		2013-565 6 OF 9

MITIGATION PLAN

Office: 206-236-1700 ext. 3

www.seabornpiledriving.com

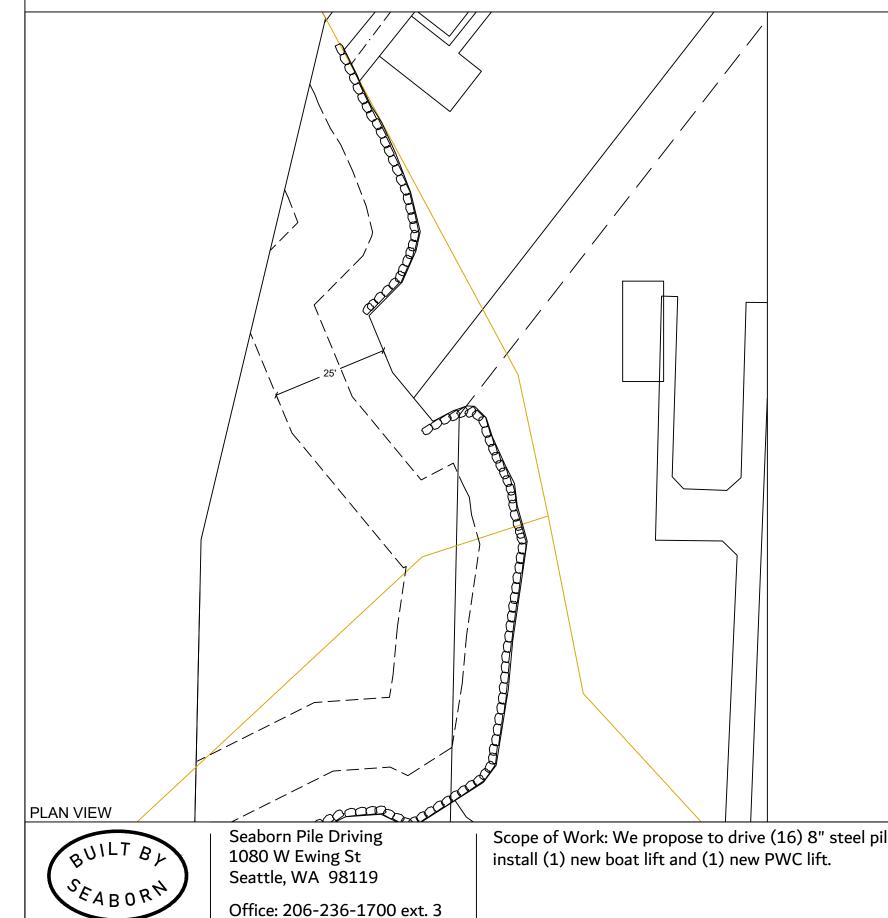
ESTD 1947 .

		-
		<complex-block><complex-block></complex-block></complex-block>
Notes:		SEE LANDSCAPE PLAN BY OTHERS
 Shrubs are show, and shall be planted, at least five feet on center. Trees an center. 	re show, and shall be planted, at least ten feet to	
2. The property owner will implement and abide by the shoreline planting pla concurrent with the work authorized by this permit. A report, as-built draw have been installed or a report on the status of project construction will be Seattle District, Regulatory Branch, within 12 months from the date of per met by completing and submitting a U.S. Army Corps of Engineers approve	ving and photographs demonstrating the plants e submitted to the U.S. Army Corps of Engineers, mit issuance. This reporting requirement may be	
3. The property owner will maintain and monitor the survival of installed sho Corps of Engineers accepts the as-built report. Installed plants shall achieve Installed plants shall achieve at least 80% survival during monitoring Years number of plants installed in accordance with the approved riparian planti with native riparian species in order to meet the survival performance star	e 100% survival during monitoring Years 1 and 2. 3, 4 and 5. Percent survival is based on the total ng plan. Individual plants that die will be replaced	
4. The property owner will provide annual monitoring reports for five years (report will include written and photographic documentation on plant mort whether the performance standards are being met. Photos will be taken fr monitoring year. In addition to photos at designated points, photo docum planting area. Submitted photos will be formatted on standard 8 1/2 x 11 and clearly labeled with the direction from which the photo was taken. Th appropriate drawing. Annual shoreline planting monitoring reports will be Seattle District, Regulatory Branch, by November 31 of each monitoring year completing and submitting a U.S. Army Corps of Engineers approved Mitig	tality and replanting efforts and will document rom established points and used repeatedly for each entation will include a panoramic view of the entire " paper, dated with the date the photo was taken, he photo location points will be identified on an e submitted to the U.S. Army Corps of Engineers, ear. This reporting requirement may be met by	
$ \begin{array}{c} & Seaborn Pile Driving \\ & 1080 W Ewing St \\ & Seattle, WA 98119 \end{array} $	Scope of Work: We propose to drive install (1) new boat lift and (1) new	(16) 8" steel piles and construct a new dock with grated o PWC lift.
Office: 206-236-1700 ext 3		

	King County Lake Washington	-ast Updated: 6/30/2023 4:21 PM Shop
DE LOGENNO BIDES AND WEINVENS BIDES TRUATION TRUATION FOR SPACING TRUATION CONTINUE OF ANT CONTINUE OF ANT CON	County: Location:	st Updated: 6/30/
A MARKAN OF THE TOP OF	Applicant: Cherberg Residence 9418 SE 33rd Street	Mercer Island, WA 98040 La:
	Applican	" Created:
	ilNEERS 1919 7, Township 24, Range 05	GRAUE JAMES THOMAS III 9422 SE 33RD ST 98040
	Datum: CORPS OF ENGINEERS 1919 SE Quarter Of Section 07, Township 24, Rang	Adjacent Owners: GRIFFITH HAL E+JOAN I 9410 SE 33RD ST 98040
decking material. We also propose to	SHEET	A7.0
	NWS-2 PAGE	013-565 7 OF 9

EXISTING PLANT PLAN

ESTD 1941



www.seabornpiledriving.com

SEE LANDSCAP **BY OWNE**

Scope of Work: We propose to drive (16) 8" steel piles and construct a new dock with grated

	NWS-2013 PAGE 8 O	
decking material. We also propose to	SHEET	
	Datum: CORPS OF ENGINEERS 1919 SE Quarter Of Section 07, Township 24, Range 05	Adjacent Owners: GRIFFITH HAL E+JOANI 9410 SE 33RD ST 98040 9410 SE 33RD ST 98040
PE PLAN R	Applicant: Cherberg Residence 9418 SE 33rd Street Mercer Island, WA 98040	 Created:
	County: King County Location: Lake Washington	Last Updated: 6/30/2023 4:21 PM Shop
	nty shington	1 Shop

GENERAL NOTES:

MATERIALS SPEC LIST:

Lifts: Aluminum

- * Boat Lift 10'x12'
- * PWC Lift 5'x8'

Decking Material: FRPP - Fiberglass reinforced polypropylene

Open space percentage:

- * Surface 43%
- * 18" Dock Height 61%

SEWER:

* All sewer is field verified by probing the lake bed manually during the allowed work windows for the area.

PILES:

* All new piles are epoxy coated steel piles

CODE REFERENCES: Mercer Island We are applying for the permit to be reviewed under t "Development Standards for New and Expanded Moorage

Last permit issued for property: Dock established/constructed: date





Seaborn Pile Driving 1080 W Ewing St Seattle, WA 98119 Office: 206-236-1700 ext. 3

www.seabornpiledriving.com

Scope of Work: We propose to drive (16) 8" steel piles and construct a new dock with grated install (1) new boat lift and (1) new PWC lift.

	NWS-20 PAGE 9	
decking material. We also propose to	SHEET	A9.0
	Datum: CORPS OF ENGINEERS 1919 SE Quarter Of Section 07, Township 24, Range 05	Adjacent Owners: GRAUE JAMES THOMAS III GRIFFITH HAL E+JOAN I GRAUE JAMES THOMAS III 9410 SE 33RD ST 98040 9422 SE 33RD ST 98040
	Applicant: Cherberg Residence 9418 SE 33rd Street	Mercer Island, WA 98040 Created:
the: ge Facilities" per MIMC 19.07.110(6)(a).	County: King County Location: Lake Washin	Last Updated: 6/30/2023 4:21 PM Shop
	King County Lake Washington	M Shop





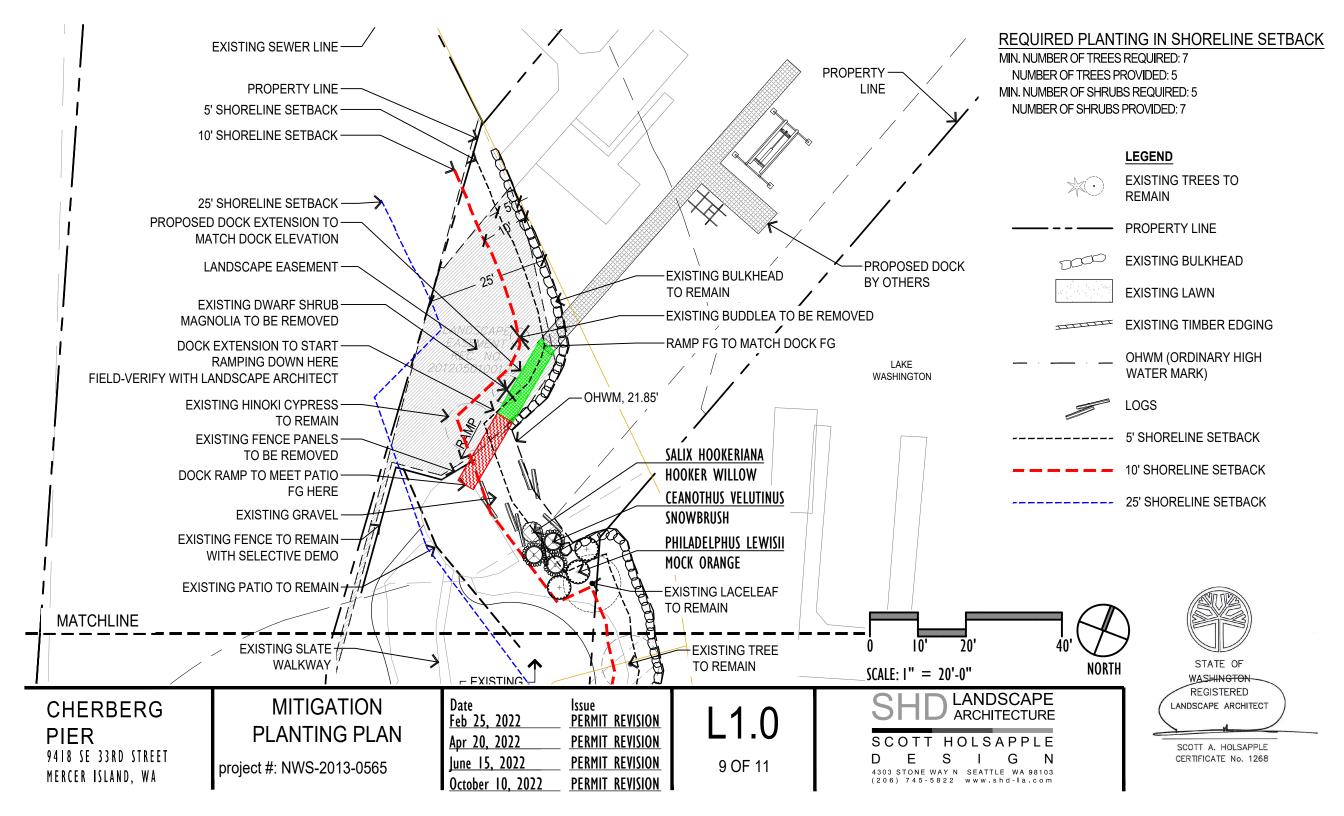
PROJECT #: NWS-2013-0565 OCTOBER 10, 2022

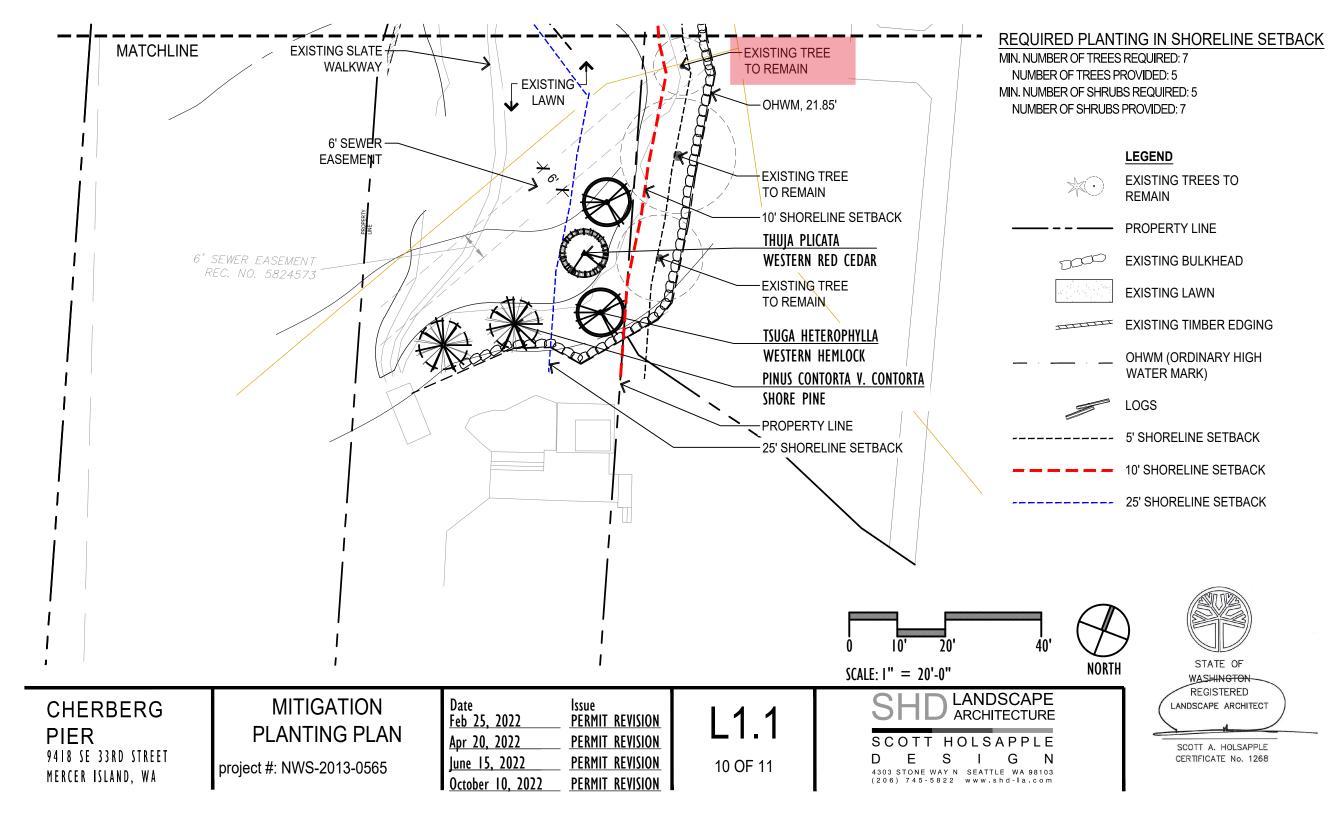
CHERBERG PIER 9418 SE 33RD STREET MERCER ISLAND, WA

MITIGATION PLANTING PLAN

SCOTT HOLSAPPLE D E S I G N 4303 STONE WAY N SEATTLE WA 98103 (206) 745-5822 WWW.shd-la.com

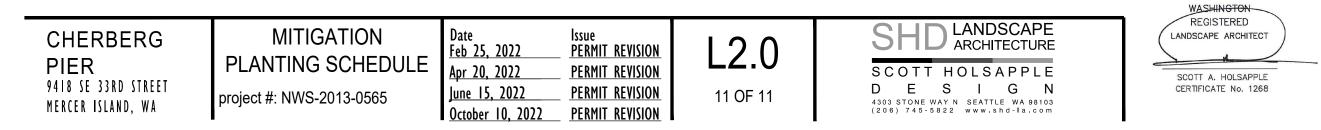
SHEET 9 OF 12





CHERBERG PLANT SCHEDULE

QTY	BOTANICAL NAME	COMMMON NAME	SIZE	NOTES
TREES				
2	PINUS CONTORTA V. CONTORTA	SHORE PINE	6' HT.	FULL AND WELL ROOTED
1	THUJA PLICATA	WESTERN RED CEDAR	6' HT.	FULL AND WELL ROOTED
2	TSUGA HETEROPHYLLA	WESTERN HEMLOCK	6' HT.	FULL AND WELL ROOTED
SHRUBS				
3	CEANOTHUS VELUTINUS	SNOWBRUSH	2 GAL., 5' HT.	5' O.C., FULL & WELL ROOTED
3	PHILADELPHUS LEWISII	MOCK ORANGE	2 GAL., 5' HT.	5' O.C., FULL & WELL ROOTED
1	SALIX HOOKERIANA	HOOKER WILLOW	2 GAL., 5' HT.	FULL AND WELL ROOTED
	TREES 2 1 2 SHRUBS 3 3 3	TREES2PINUS CONTORTA V. CONTORTA1THUJA PLICATA2TSUGA HETEROPHYLLASHRUES3CEANOTHUS VELUTINUS3PHILADELPHUS LEWISII	TREES2PINUS CONTORTA V. CONTORTASHORE PINE1THUJA PLICATAWESTERN RED CEDAR2TSUGA HETEROPHYLLAWESTERN HEMLOCKSHUESSNOWBRUSHSNOWBRUSH3PHILADELPHUS LEWISIIMOCK ORANGE	TREES 2 PINUS CONTORTA V. CONTORTA SHORE PINE 6' HT. 1 THUJA PLICATA WESTERN RED CEDAR 6' HT. 2 TSUGA HETEROPHYLLA WESTERN HEMLOCK 6' HT. 3 CEANOTHUS VELUTINUS SNOWBRUSH 2 GAL., 5' HT. 3 PHILADELPHUS LEWISII MOCK ORANGE 2 GAL., 5' HT.



STATE OF